

Beaverton Creek Trail Segments #3 & 4 Hocken Ave. to Westside Trail

Virtual Community Meeting
May 20, 2021

THPRD Community Visioning

Led by Visioning Tašk Force



diverse community volunteers

- Multilingual: 7 different languages spoken
- Multigenerational
- Geographically different areas of THPRD

Engagement Numbers



10,500 people reached







engagement opportunities

Different WAYS of collecting IDEAS

Regional

Award winner

under-represented communities

Inclusive community engagement with

younger populations and historically

ONLINE SURVEY ****

Translation/ Interpretation in

- Arabic
- Chinese
- English
- Korean
- Spanish

2020

AROLD M. HAYNE

Award

Vietnamese

Vision Goal Areas





Everyone

Welcoming and Inclusive









Accessible

and Safe



Community Visioning Goal Areas

Vision Action Plan is built upon four overarching goal areas



Welcoming and Inclusive

Ideas centered on building community, expanding the role of THPRD in people's lives



Play for Everyone

All the ways people want to play, move, and interact with THPRD



Accessible and Safe

Overall maintenance of facilities and equipment and the ability to access THPRD amenities safely



Preserving Natural Spaces

Ideas that envision opportunities for people to be in and enjoy nature



People said these things are important...





People said these things are important...

Maintain existing trails

Create a more connected and varied **trail system**







Vision Action Plan

Bringing community ideas to life

Using public input to inform upcoming THPRD projects

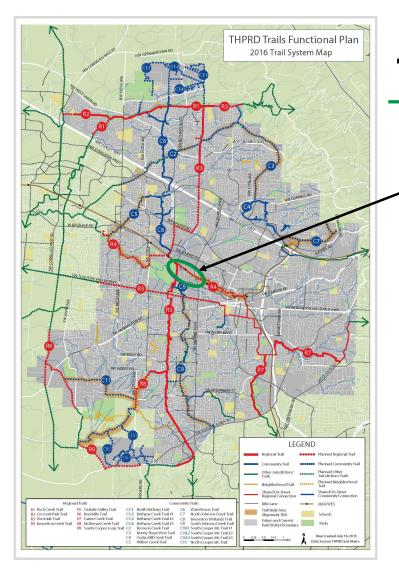


Read the Vision Action Plan: www.thprd.org/district-information/visioning/



Project Description

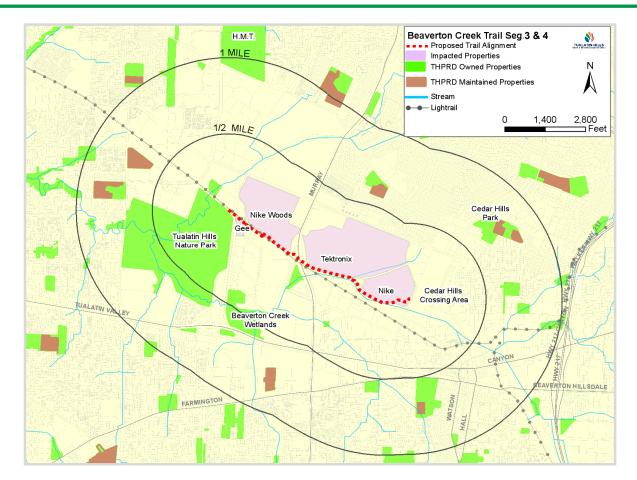
CATEGORY:	New Regional Trail
SIZE:	1.5 miles
LOCATION:	Central Beaverton - Hocken Ave. to Westside Trail
FUNDING:	Metropolitan Transportation Improvement Program (MTIP) – Regional Flexible Funds Allocation (RFFA) THPRD Matching Funds <u>Planning Phase I and Design & Construction Phase II</u>
PLANNER:	Rene' Brucker - THPRD
CONSULTANT:	David Evans and Associates (DEA)



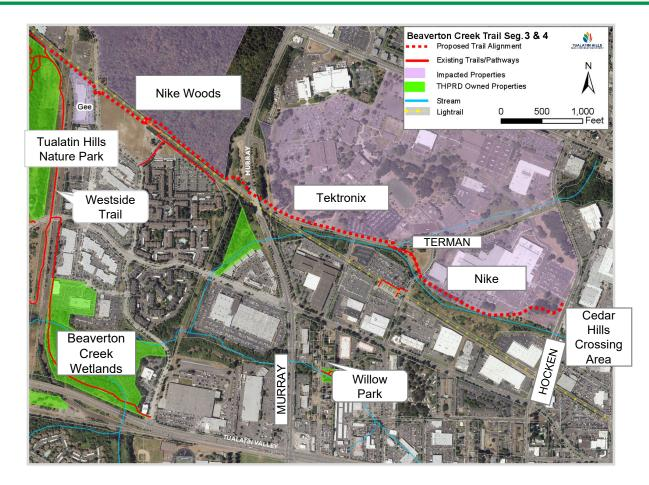
THPRD Trails Functional Plan

Beaverton Creek Trail Segments #3 & 4

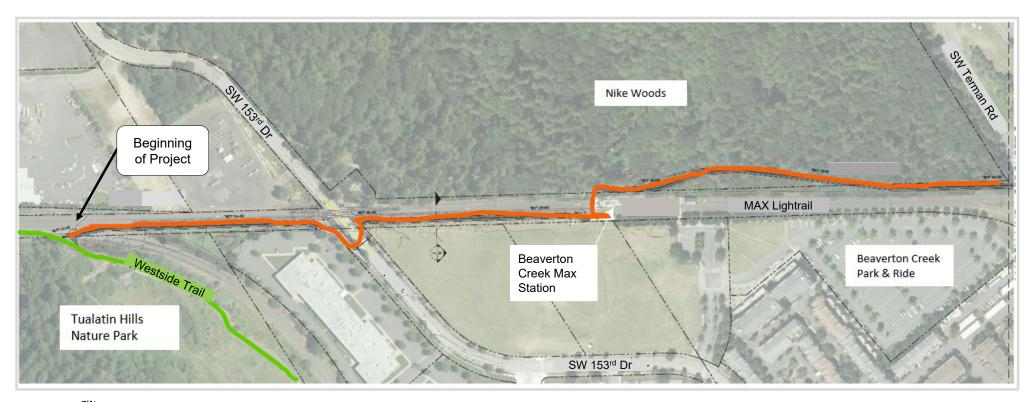
Vicinity Map



Site Map

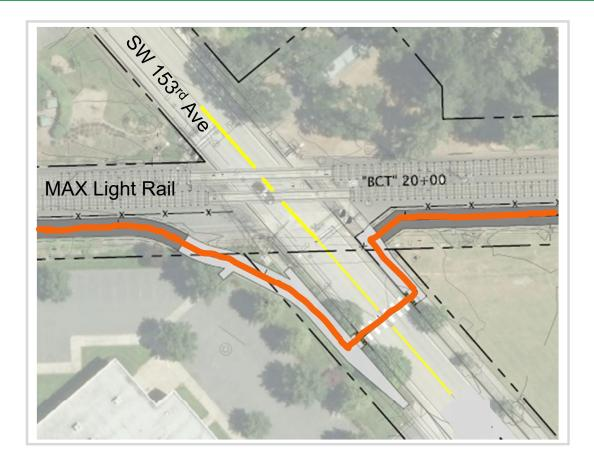


Preferred Concept Plan - Section 1





SW 153rd Ave Crossing Option



- □ Warning signs
- Possibly flashing lights
 - as deemed necessary
- □ Reduce curb radius
- Anticipate lighting at all

road crossings

Directional fencing

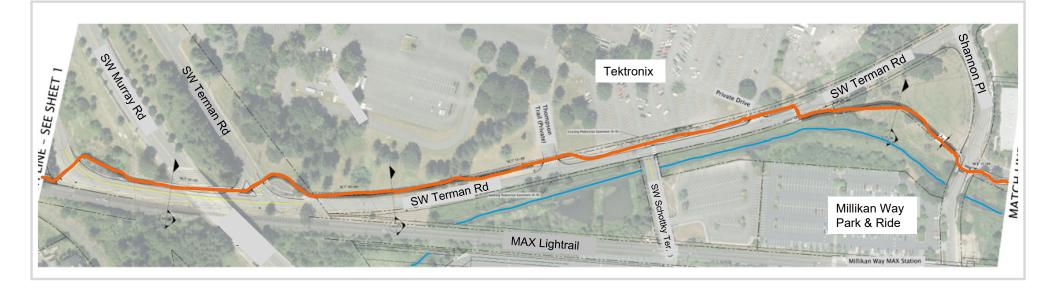
Looking West at 153rd Crossing



Looking West at Beaverton Creek Station



Preferred Concept Plan - Section 2





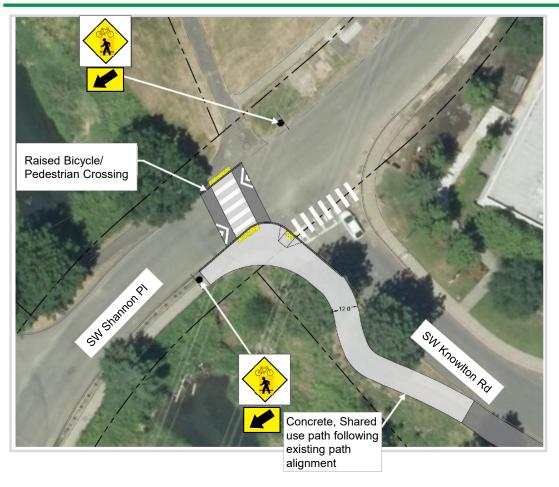
Looking East Toward Murray Underpass



Looking West From Shannon & Nike Entry

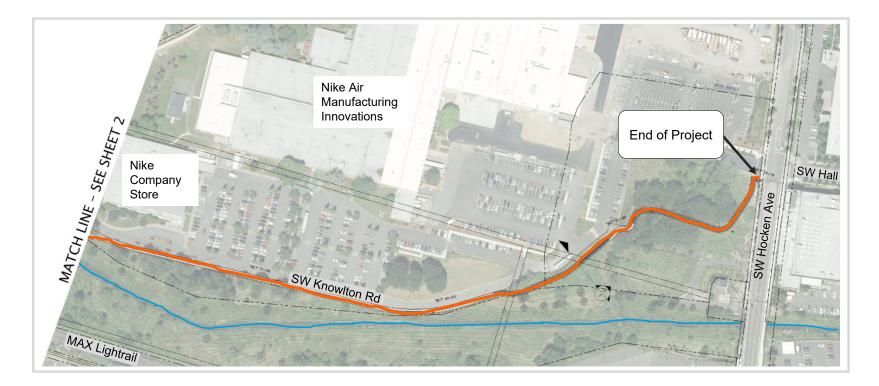


Shannon Place Intersection Improvements




- □ Raised crosswalk with striping
- □ Warning signs
- Possibly flashing lights as deemed necessary
- □ Reduce curb radius
- Anticipate lighting at all road crossings

Preferred Concept Plan - Section 3





Existing Trail at Hocken & Hall



Next Steps

Community Engagement - Winter / Spring 2021



Preferred Alternative Development - Summer 2021



Seek Additional Funding as needed: Potential Grants - RFFA, LWCF & Oregon Community Paths



Construction Documents & ROW - 2022 - 2024



Construction – 2025 - 2026



Thank you for your time. Questions / Comments?